# **BEVOND BOUNDARIES**

#### **BAY AREA PLACE PLAN** 11TH-13TH JULY 2023







### FINAL THINK SPACE PRESENTATION

... but this is just the start

#### NOTES

This is a copy of the final slideshow, as presented at the end of the Three-Day Think Space. The only additions are these caption and annotation boxes to provide context and explanation, together with some minor presentational changes.

The final presentation was made live at the end of the Think Space on Thu 13th July 2023 and this annotated version was issued on Mon 24<sup>th</sup> July 2023.



A big thank you to everyone who has contributed so much over the last three days....

> It is estimated that 250+ people were engaged over the three days. This includes repeat visits. The Project Team are grateful to everyone for their inputs to the process.

.... school children (old and young), business owners, interest groups, community organisation, local government, residents, locals, visitors, volunteers and everybody with a passion for the Bay Area

> The process was designed in such a way to allow a wide variety of people, with different backgrounds and interests to get involved.

The team has been listening to everything you've been saying. What you are about to see is the result of just three intensive days.

This is <u>not</u> the finished plan. It is a work in progress, but some important themes can now be assembled.

It is important to stress that this slideshow is a snapshot of a work in progress and not a finished report or set of recommendations.



#### STØRIE <sup>THE</sup> PLACE BUREAU

#### Richard, Laura, Rosanna, Noel & Kimelle

This project is a team effort based on a collaboration of three practices – Feria Urbanism, Støriie and The Place Bureau.

The team for the Three-Day Think Space was Richard, Laura, Rosanna, Noel & Kimelle.

## Our Task To produce a "Place Plan" for the Bay Area

The reason for the Think Space was to generate crowdsourced content to inform the Place Plan for the Bay Area.

The Project Team designed a process that would encourage a co-creative approach between the community and the consultants.

**BEYOND BOUNDARIES** 

BAY AREA PLACE PLAN 11TH-13TH JULY 2023

#### **A Place Plan?**

This will be a mix of recommendations linked to economy, environment, culture, society, community, architecture, urban design, access, branding and identity

A Place Plan is a holistic and broad-based report, with actions and recommendations that will span a series of different topics. The Place Plan will establish a series of principles and values for the Bay Area in the form of a framework.

This framework will support decision-making processes when more detailed, sitebased projects are being considered.

### **Range of Techniques**



Walking Tours



Written Feedback



Mapping Tasks



**Drawing Ideas** 



**Drop-In Exhibitions** 



**Group Discussions** 



**Artificial Intelligence** 



**Building Tasks** 

The Three-Day Think Space involved a wide range of techniques held at different times of the day to help maximise participation.

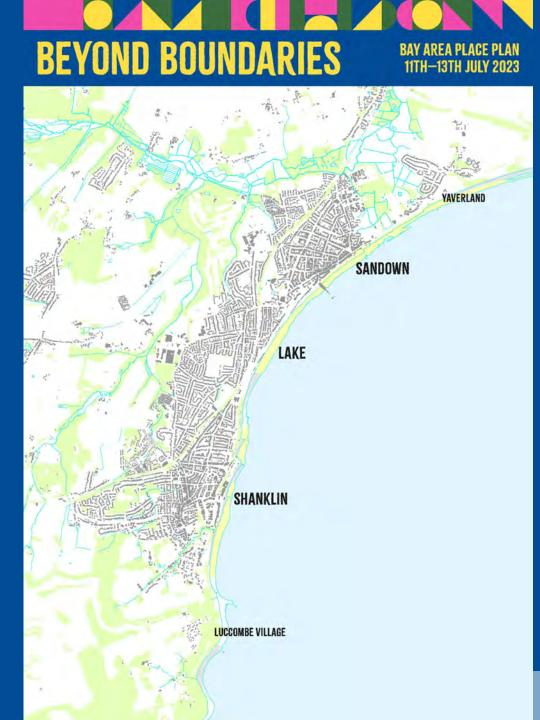
### How?



DAY 01	DAY 02	DAY 03
TUE 11TH JULY	WED 12TH JULY	Thu 13th July
REDISCOVERING OUR ROOTS	NAVIGATING THE PRESENT	CHARTING THE FUTURE
Honouring the past &	BUILDING RESILIENT	CO-CREATING A
Embracing the present	Communities for today	Sustainable bay area
10AM - 11.30AM	10AM - 10.30AM	10AM - 12PM
OPENING SESSION	OPENING SESSION	Youth Workshop
AUDIT OF BAY AREAS ASSETS	RECAP ON DAY ONE AND	Gatten & Lake Primary
THE PAST AND THE PRESENT	INTRODUCTION TO THE	School Daklyn Gardens,
SEE WORKSHEET ATTACHED	SECOND DAY	Shanklin P037 70g
11.30PM - 1PM	10.30AM - 1PM	12PM - 4PM
Mapping Task	CASE STUDIES WORKSHOP	Drafting the plan
Plotting the Landmarks	WHAT IS HAPPENING	Everybody welcome to
and Locations	IN OTHER COASTAL	Help draft the final
see Map Attached	COMMUNITIES?	Presentation materials
1.30PM - 3.30PM Site visits Guiding Walks to the Focal Points and Areas of Change	1.45PM - 2.45PM Youth Workshop Broadlea Primary School Newport Road, Sandown P036 9PE	
3.30PM - 4.30PM Plenary Session What we have learned & The plan for second day (parallel youth event off-site)	3.30PM - 4.30PM PLENARY SESSION WHAT WE HAVE LEARNED & THE PLAN FOR THIRD DAY (PARALLEL YOUTH EVENT OFF-SITE)	
7PM - 9PM	7PM - 9PM	7PM - 9PM
BUSINESS FOCUS GROUP	OPEN STUDIO SESSION	FINAL PRESENTATION
The Town House Bar	EVERYBODY WELCOME TO	OF THE IDEAS GENERATED
54 High Street, Shanklin	SEE THE WORK IN PROGRESS	OVER THE THREE DAYS
P037 6JN	AND TO CONTRIBUTE IDEAS	Q+A & NEXT STEPS

This was the programme of events over the Three Days....

### Where?



.... and this was the geographical area of the study.

#### BAY AREA PLACE PLAN ENVIRONMENT

#### WHERE WE'VE BEEN

The Isle of Wight is part of the Cretaceous coast, with rocks from the Cretaceous period (which spanned around 145 to 66 million years ago) holding an incredible diversity of dinosaur and other fossils.

In 2019 UNESCO awarded the Isle of Wight biosphere reserve status. It is one of seven in the UK. This promotes conservation, as well as providing a remit for education about sustainable management of biodiversity.

The Isle of Wight Area of Outstanding Natural Beauty was designated in 1963. It is managed by the Isle of Wight AONB Partnership, who are based in Sandown.

The area is home to one of the longest sandy beaches in the UK The Bay Area is home to one of the UKs best collections of fossils at The Dinosaur Isle Museum How does the unique geology and biodiversity of the Bay Area make this place unique?



#### WHERE WE ARE NOW

Like many coastal areas around the world, the Bay Area is coming to terms with its future in the context of global warming and sea level rise. Residents are concerned about the impact of these issues on homes, businesses, and public amenities like beaches and cliff paths.


Some of the area's open spaces have been assessed as low quality and there is a lack of provision for allotments and community gardens.

The issue of coastal erosion has been illustrated by a recent cliff fall at Small Hope Beach, Shanklin Much of the seafront and open spaces in the area is land in public ownership



In advance of the Three-Day Think Space, the Project Team researched and produced a series of Fact Sheets to help set the scene and provide an understanding of the issues.





dens. Do you feel that our relationship with nature will provide challenges or solutions in the future? This reso

#### **BAY AREA PLACE PLAN** CULTURE

#### WHERE WE'VE BEEN

The Isle of Wight is known for its connections to literature and art, as a place that inspires creative and scientific works, including by visitors who spent time in the Bay Area. Famous visitors include Charles Darwin - who began writing The Origin of Species here in 1858 - Lewis Carroll, Jane Austen, John Keats and JMW Turner.

The area is home to the island's oldest tourist attraction, Shanklin Chine, an ancient gorge much admired by literary and royal visitors.

The Bay Area is home to listed buildings and infrastructure, like forts, churches, and the Shanklin Cliff Lift

Sandown has held a carnival since 1899 and it is still going strong today

What contributions have our famous visitors made to the culture and identity of The Bay Area?



#### WHERE WE ARE NOW

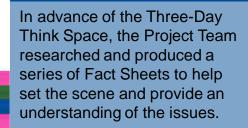
Shanklin Theatre opened in 1879 and still operates a full programme of shows, dramas, and school workshops.

Other organisations are also working to inspire a creative coastal revival, such as Boojum & Snark based on Sandown High Street. They operate as a microbrewery, gallery and co-working space and are motivated by reconnecting to the area's past and cultivating pride in the area.

Sandown is home to the National Poo Museum, a micro-museum which aims to break down the taboo surrounding poo

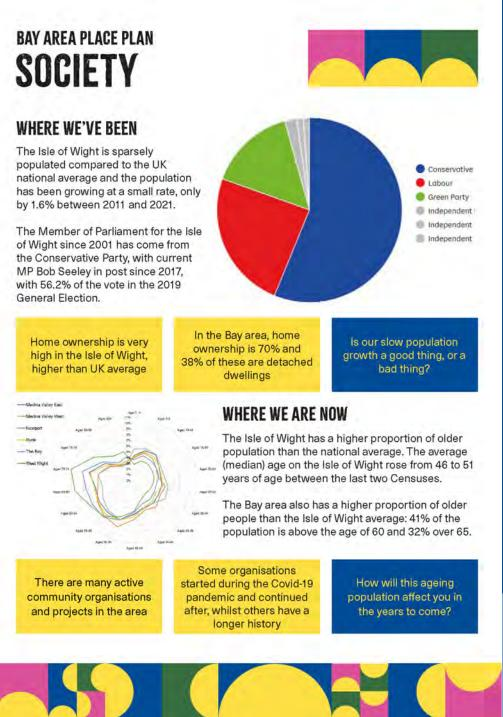
The Isle of Wight was the last area of English paganism until 686CE when Cædwalla of Wessex conquered the island

Which Bay Area cultural facilities do you visit on a regular basis?









In advance of the Three-Day Think Space, the Project Team researched and produced a series of Fact Sheets to help set the scene and provide an understanding of the issues.

### BAY AREA PLACE PLAN

#### WHERE WE'VE BEEN

The Bay Area grew as a tourist destination in the 19th century and 20th century, following the arrival of the Ryde Pier Head to Ventnor railway line in 1864.

Visitors were attracted by the Bay Areas long stretches of sandy beaches and sandstone cliffs, the most dramatic of which can be found in Shanklin and Lake.

The Isle of Wight played a role in building Britain's biggest space rockets during the 1950s and 1960s, a story told in the Wight Aviation Museum just outside Lake.

Residents may remember coal-powered gas works and the gas holders which remained until the 1970s Shanklin Pier was built in 1890, rebuilt after WWI and demolished in 1993 after storm damage

What are your memories of living and working in the Bay Area?

#### WHERE WE ARE NOW

The Isle of Wight is generally more affluent than the rest of the UK, but the Bay Area has pockets of deprivation. The Bay Area receives half a million visitors a year, but along with many UK coastal areas, it has seen a decline in visitor numbers. The Ocean Hotel and The Grand Hotel in Sandown have become highly visible symbols of this decline.

13% of the areas which make up Sandown are in the top 20% most deprived areas in the UK Employment in healthcare is increasing to address demand from an ageing population Do you feel optimistic about the future economic prospects of the area, or are you concerned?



In advance of the Three-Day Think Space, the Project Team researched and produced a series of Fact Sheets to help set the scene and provide an understanding of the issues.